







Gensler



LAND AND ANCESTOR ACKNOWLEDGMENT

O1 THE AGRO-ECO DISTRICT PROJECT RECAP



HOW WE GOT HERE: A VISION FOR THE TRAIL

2005

Englewood Quality of Life plan recommends an urban agriculture district around 59th Street

2006

Growing
Home
opens
Wood Street
Urban Farm

2007

Burnham Trails Centennial Plan 12008

Greater
Englewood
Community
Plan by
DPD

2009

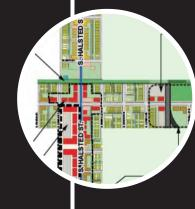
New ERA Trail Community Vision Plan

Greater
Englewood
Task Force +
Openlands

2014

Green Healthy
Neighborhoods
plan by DPD proposes
the trail and urban
agriculture













2005

2010

2015

HOW WE GOT HERE: A VISION FOR THE TRAIL

2016

Health Impact Assessment says trail can remediate health inequities

New Century Trail Plan

2017

Grow Greater Englewood established

59th Street Line Concept Plan by DPD

2018

City of Chicago obtains the elevated line

2021

Englewood Village Farm and Plaza established

GGE+ **SmithGroup Englewood** Nature **Trail Plan**

2022

Englewood Nature Trail Framework Plan begins

CDOT begins Phase I **Engineering**

RAISE Grant Awarded

2026

Anticipated construction start



2015





2020






2026







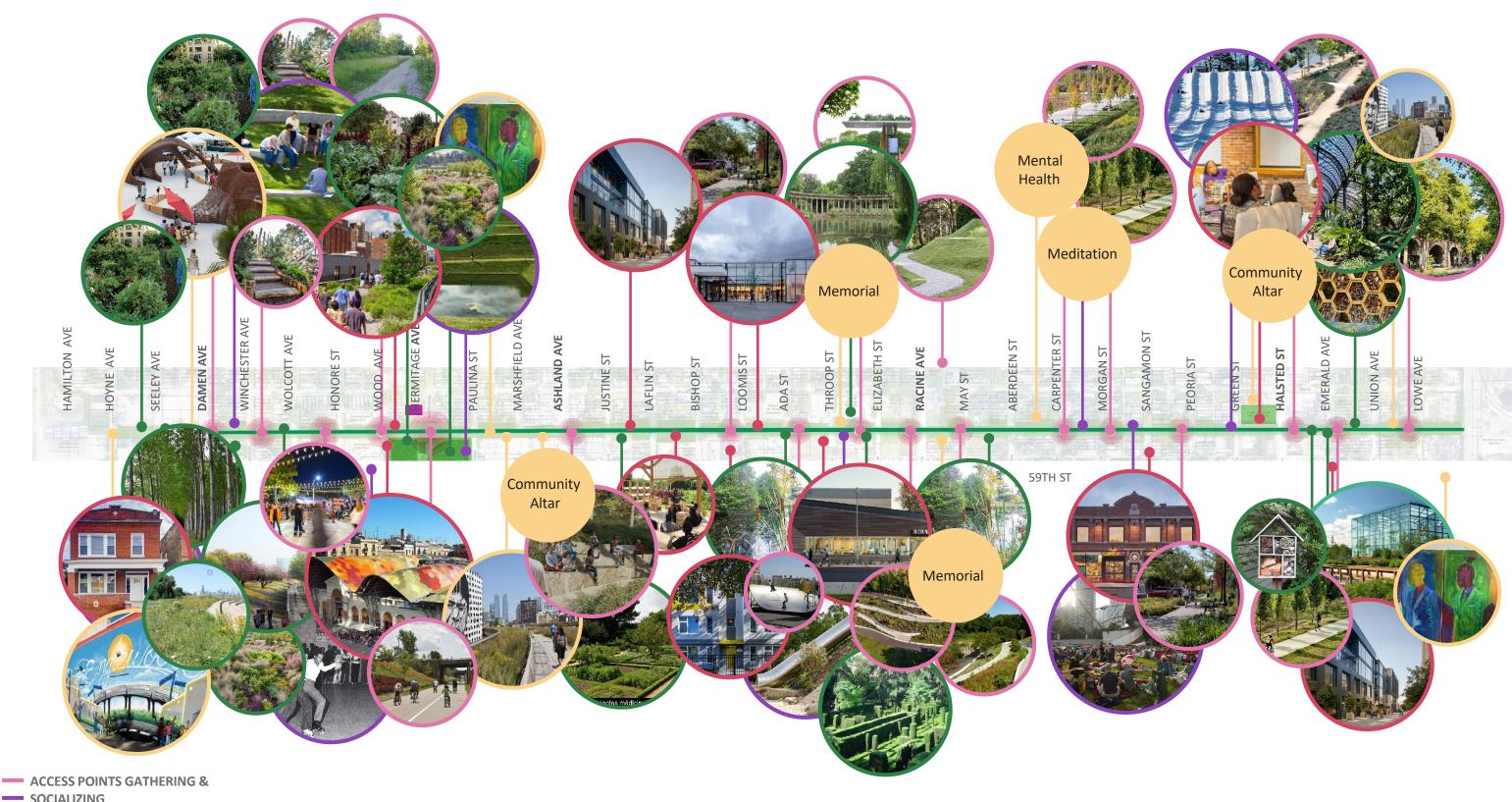








HOW WOULD YOU DO IT?



SOCIALIZING

BIOREMEDIATION, GARDENS & FARMING

ECONOMIC DEVELOPMENT& ACTIVATION

PUBLIC ART & MEMORIALS




COMMUNITY WEALTH BUILDING (CWB) UPDATE

The CWB Planning and Pre-Development Grant is a nearly \$4 million program that awarded up to \$150,000 to 27 early-stage CWB projects.

In May 2023, The Englewood Community Investment Vehicle was awarded a maximum grant of \$150,000 to start a community investment vehicle in Englewood.

What is a Community Investment Vehicle (CIV)?

CIVs are a legal structure that allows residents to pool their financial resources to buy and control neighborhood real estate assets, such as shopping centers or multifamily housing.





LAND USE PLAN GUIDING PRINCIPLES

1. COMMUNITY FIRST

Honor, reflect and build from the rich history of Black culture and the current Black residents of Englewood and West Englewood that ensures accountability and community sustainability.

2. STRENGTH

Preserve and enhance the resiliency of the natural habitat of the trail, adjacent areas and that of the residents.

3. HEALTH AND SECURITY

Create an Agro-Eco district with the Englewood Nature Trail at the center that follows an agroecology approach to improve the social determinants of health of the residents of Englewood and West Englewood by providing a safe place to work, heal, play, celebrate and grow food.

4. STABILIZE

Position the land surrounding the trail to provide a sustainable future and economic security for the current residents of Greater Englewood by providing opportunities to create generational wealth via community investment and by stabilizing housing.

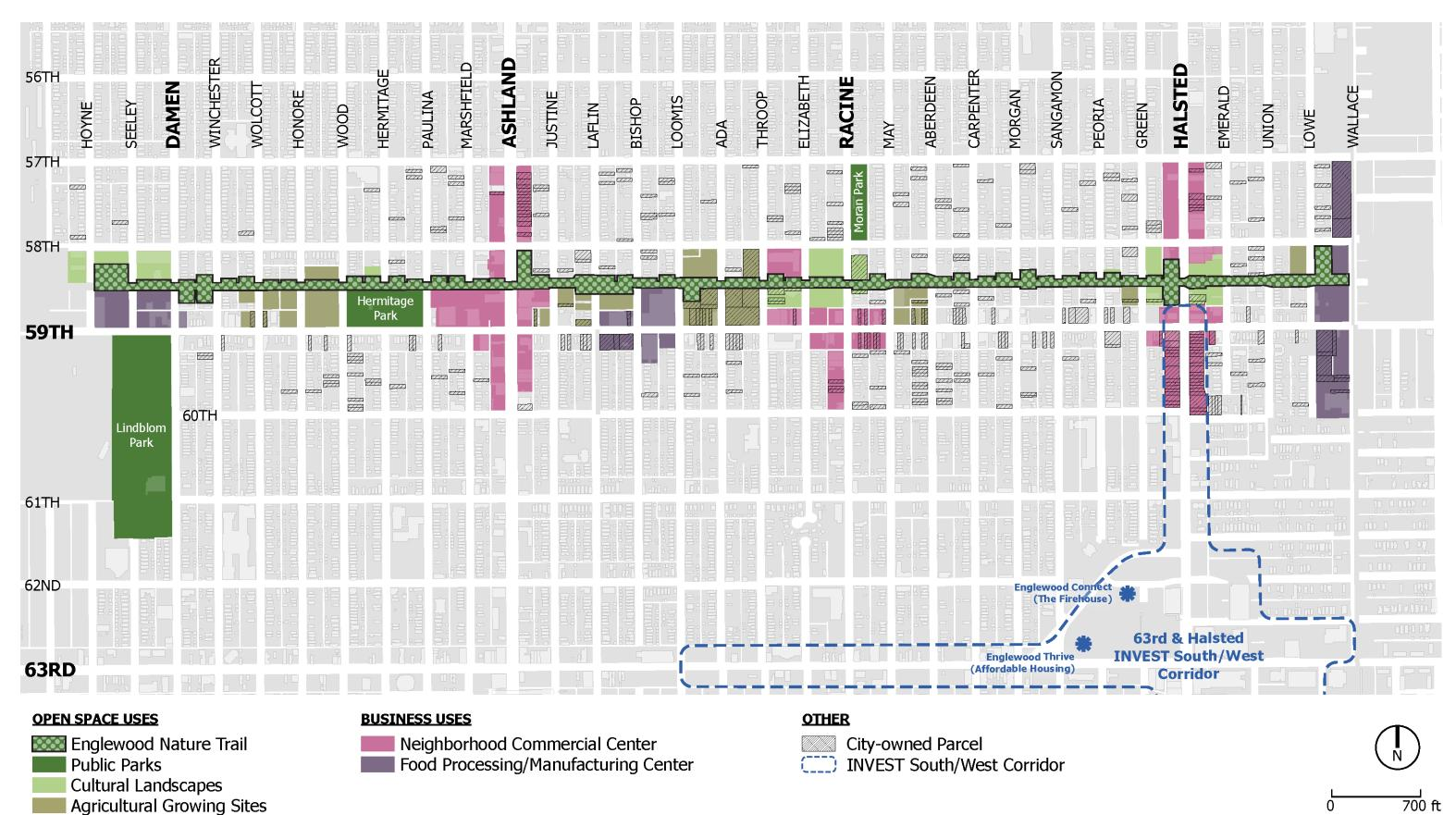
5. PATHWAYS FOR WORK AND WEALTH

Provide economic, educational and career opportunities for residents through the planning, design, remediation, construction and management of the public land and throughout the Englewood Agro-Eco District.

NOVEMBER 2022 MEETING TRAIL NODES AND SPACES NODE 4 NODE 1 NODE 2 NODE 3 NODE 5 HERMITAGE PARK **BONTEMPS** HALSTED AND ASHLAND AND RACINE



MAY 2023 MEETING - LAND USE



AGRO-ECO DISTRICT COMMUNITY COMPACT



ACTIVITY AND DISCUSSION: WHAT IS THE CHARACTER OF EACH NODE?

FIVE TRAIL NODES



WHAT IS THE CHARACTER OF EACH NODE?

Character planning focuses on the way an area looks and how it functions, instead of only how it is used.

Character planning says what unique attributes set a place apart, what existing features are valued, and how a place should look and feel in the future.

EXAMPLES TO CONSIDER

Do I wish this space had more greenery?

Is there a building I always look towards and love?

Would this place be easier to access with a wider sidewalk?

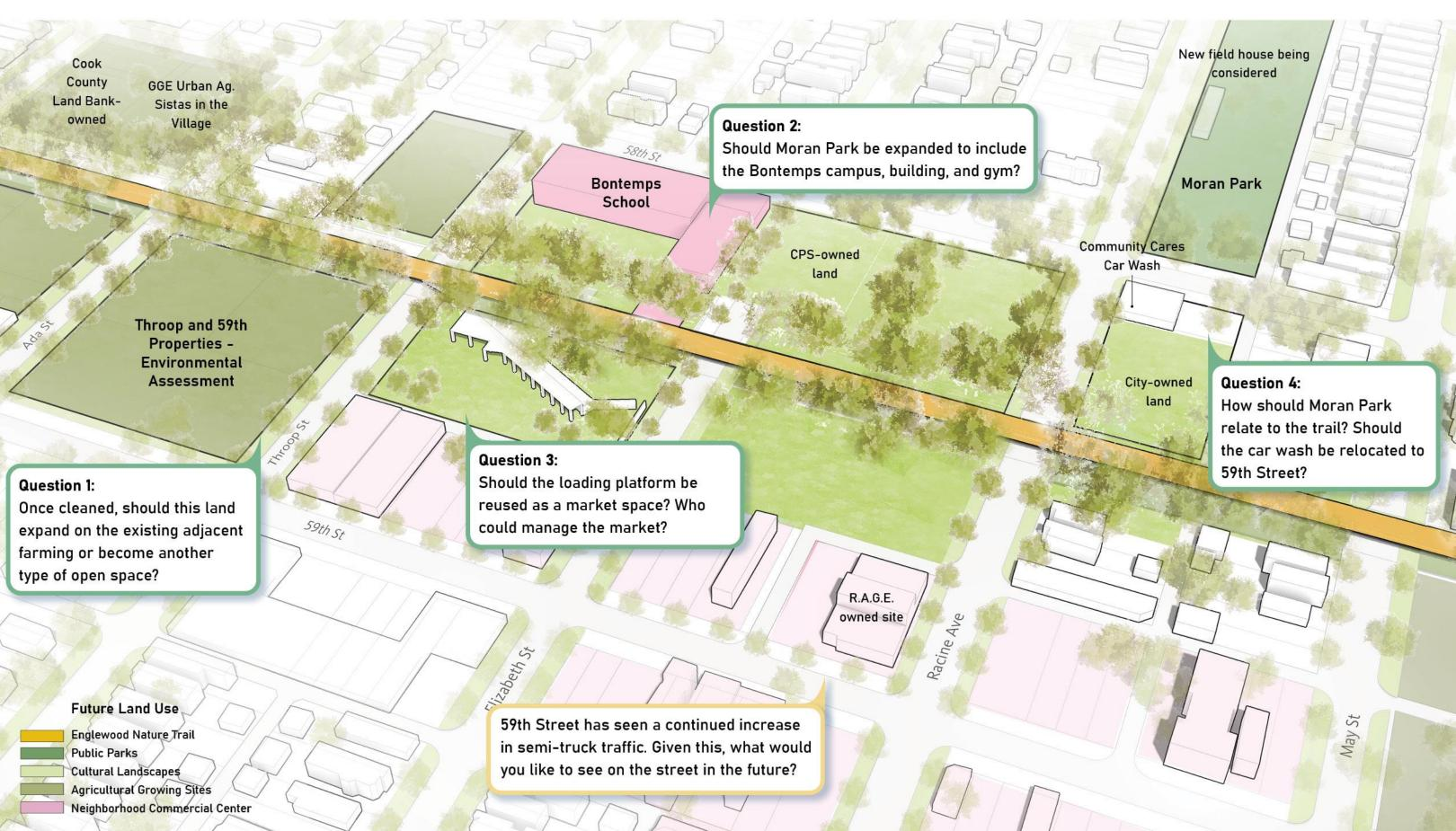
TABLE FOCUS: TWO NODES



NODE #3 RACINE CORRIDOR ··· in a sille politic politic ASHLAND AVE Sherman Park HERMITAGEAVE **BISHOP ST** Moran Park Former Arna Bontemps **Elementary School** The Regenerator at 61ST ST Woods School 63rd and Racine 62ND ST CTA Station GoGreen on Racine Market **Future Land Use** Englewood Nature Trail Cultural Landscapes Agricultural Growing Sites Ogden Park **Neighborhood Commercial**

Food Related Manufacturing or Business

RACINE CORRIDOR







HOW SHOULD MORAN PARK RELATE TO THE TRAIL?

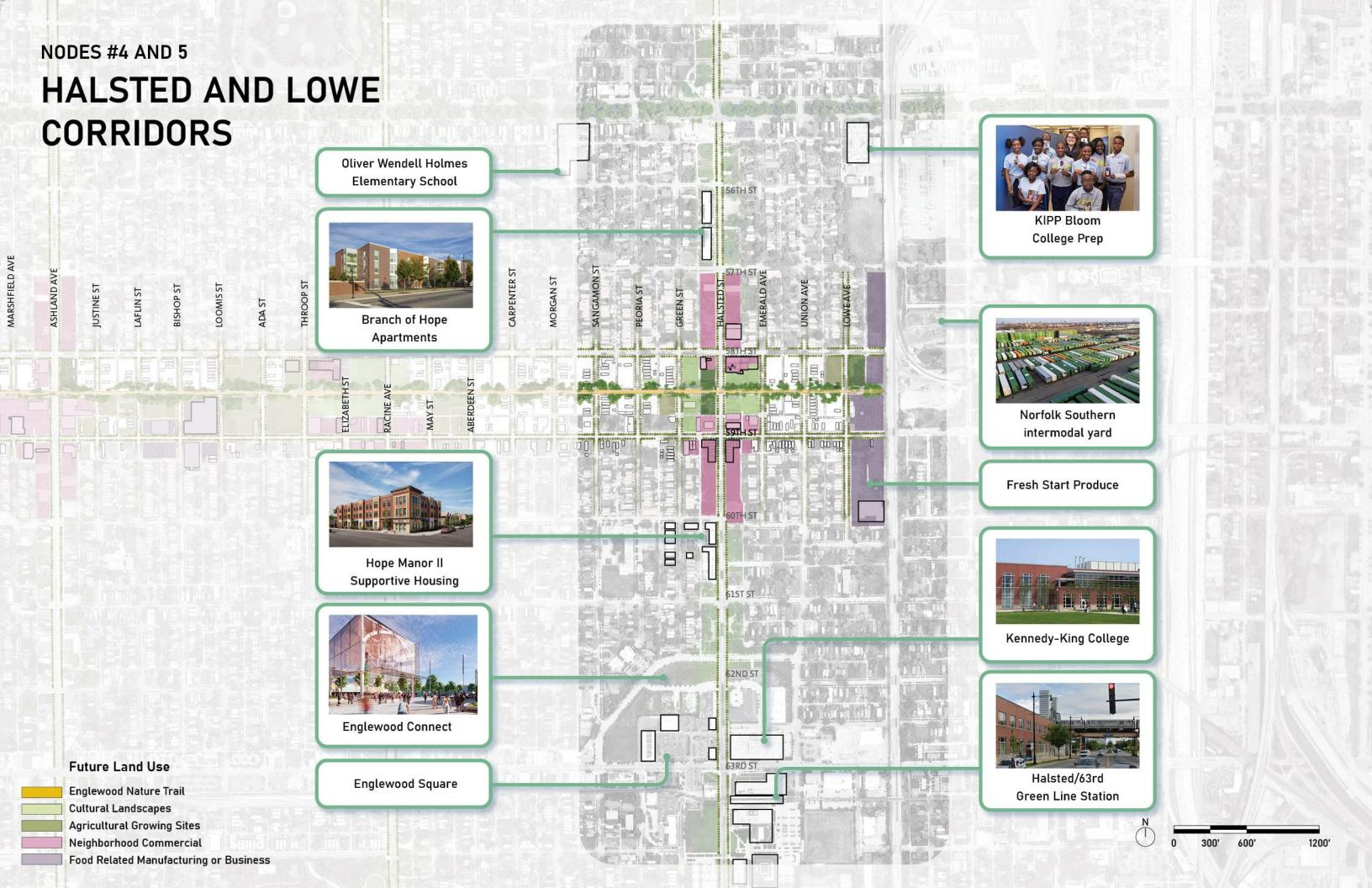












HALSTED CORRIDOR

